# **Public Document Pack**

# **Notice of Meeting**

#### Cabinet

Councillors Simon Werner (Chair), Lynne Jones (Vice-Chair), Richard Coe, Geoff Hill, Joshua Reynolds, Catherine Del Campo, Adam Bermange, Karen Davies and Amy Tisi

#### Thursday 27 July 2023 7.00 pm Grey Room - York House - Windsor & on <u>RBWM YouTube</u>



#### Supplement

ltem	Description	Page			
11	Public Spaces Protection Orders Consultation         Leader of the Council and Cabinet Member for Community Partnerships,         Public Protection & Maidenhead         To note the report and consider the Royal Borough of Windsor and         Maidenhead, Antisocial Behaviour Crime and Policing Act 2014, Public Space         Protection Order (Alcohol Consumption) Order 2023 and the Public Space         Protection Order (Barbeques) Order 2023 and delegates authority to the         Executive Director of Place Services in consultation with the Leader of the         Council and Cabinet Member for Community Partnerships, Public Protection         and Maidenhead to approve both Orders.	3 - 26			
By attending this meeting, participants are consenting to the audio & visual					

By attending this meeting, participants are consenting to the audio & visual recording being permitted and acknowledge that this shall remain accessible in the public domain permanently.

Please contact Oran Norris-Browne, Oran.Norris-Browne@rbwm.gov.uk, with any special requests that you may have when attending this meeting.



This page is intentionally left blank

Report Title:	Introduction of Public Space Protection Actine (PSPOs)	v.u	Item 11
Contains Confidential or Exempt Information	No - Part I	ww.rbwm.go	Royal Borough
Cabinet Member:	Councillor Werner, Cabinet member for Community Partnerships, Public Protection and Maidenhead portfolio.	WWW	of Windsor & Maidenhead
Meeting and Date:	Cabinet – 27 July 2023		
Responsible	Andrew Durrant, Executive Director of Place		
Officer(s):	Services		
Wards affected:	All	1	

### REPORT SUMMARY

This report proposes the introduction of two Public Space Protection Orders (PSPOs) in Windsor, Maidenhead and Ascot.

PSPOs are intended to deal with a particular nuisance or problem in a specific area that is detrimental to the local community's quality of life, by imposing conditions on the use of that area which apply to everyone. They are intended to help ensure that the law-abiding majority can use and enjoy public spaces, safe from anti-social behaviour. A breach of a PSPO is a criminal offence.

The PSPOs to be introduced are to tackle anti-social behaviour related to the drinking of alcohol in public spaces and to prevent people from lighting barbecues in our parks and open spaces. A consultation took place between 14 June and 19 July 2023 and the results can be seen in Appendix E.

The introduction of the PSPOs supports the council's vision of **Thriving Communities** linked to increasing the percentage of residents who enjoy the borough's green spaces on a regular basis and feel that they are able to access quality green spaces easily. They also support **Inspiring Places** through reducing public concern about anti-social behaviour in the borough by taking a zero-tolerance approach, using all available enforcement powers.

# 1. DETAILS OF RECOMMENDATION(S)

#### **RECOMMENDATION:** That Cabinet meeting notes the report and:

 Considers the Royal Borough of Windsor and Maidenhead, Antisocial Behaviour Crime and Policing Act 2014, Public Space Protection Order (Alcohol Consumption) Order 2023 and delegates authority to the Executive Director of Place Services in consultation with the Cabinet Member for Community Partnerships, Public Protection and Maidenhead portfolio to approve both Orders.

# 2. REASON(S) FOR RECOMMENDATION(S) AND OPTIONS CONSIDERED

# Options

#### Table 1: Options arising from this report.

Option	Comments
To reinstate the PSPO for alcohol	A PSPO will enable the Council
consumption.	and Police to tackle the visible
	issues of street drinking and anti-
	social behaviour, thereby
This is the recommended option.	reducing incidents of anti-social
	behaviour with the aim of
	improving public confidence and
	increasing the public perception
	of safety.
To introduce a new PSPO for	This will enable authorised
barbecues.	officers to prohibit or control the
This is the recommended option.	use of barbeques, outdoor
	cooking on gas or charcoal
	fuelled facilities and other forms
	of fire on designated land
Take no action and not introduce new	This option is not recommended
PSPOs.	as it would mean PSPOs would
	not be introduced and the issues
Not recommended	would remain unenforceable
	causing distress for the people of
	the Borough.

- 2.1. In October 2014 the Anti-Social Behaviour Crime and Policing Act 2014 came into force. This Act introduced several tools and powers for use by councils and the police to address anti-social behaviour (ASB) in their local areas. These tools, which replaced and streamlined a number of previous measures, were brought in as part of a government commitment to put victims at the centre of approaches to tackling ASB, focussing on the impact behaviour can have on both communities and individuals, particularly on the most vulnerable. This act introduced the powers available to the police and local authorities to deal with anti-social behaviour. One of these measures is the use of Public Space Protection Orders (PSPO).
- 2.2. PSPOs are aimed at ensuring public spaces can be enjoyed by all free from anti-social behaviour. They are not about stopping the responsible use of the night-time economy, or preventing young people from seeing their friends but they do provide councils with another tool to help deal with persistent issues that are damaging their communities. PSPOs should focus on identified problem behaviour(s), rather than targeting specific individuals or properties.
- 2.3. The Council can make a PSPO if satisfied, on reasonable grounds that the following conditions are met in relation to the activities sought to be regulated:
  - That they are or are likely to be carried on in a public place within the Borough;

• That they have had, or are likely to have, a detrimental effect on the quality of life of those in the locality;

• The effect, or likely effect of the activities is likely to be, persistent or continuing in nature;

- Is or is likely to be such as to make the activities unreasonable; and
- Justifies the restrictions sought to be imposed by the order.

- 2.4. Any PSPO introduced is only valid for three years and must thereafter be extended if still required. Such extension is subject to the Council being satisfied that it is reasonable and necessary to do so and is subject to the same publication requirements as the introduction of a PSPO.
- 2.5. PSPOs are reviewed on an annual basis to determine if they are still appropriate. The extension period is also restricted to a maximum of three years.
- 2.6. There was previously a PSPO in place for alcohol consumption which expired 28 November 2022.
- 2.7. The use of barbecues or other fire is already forbidden in our green spaces under local bylaws as it poses a fire risk, can cause damage to grass and wildlife and often leads to littering of food packaging, spent charcoal and disposable barbecues. While most people follow this simple rule and respect local parks, every summer there are those who light barbecues in our parks, ignoring the signage and the advice of Community Wardens, thereby causing a fire hazard and environmental harm. The introduction of this PSPO will allow this existing rule to be enforced. This means the Community Wardens or other authorised officers will have the option to issue a £100 fixed penalty notice to those who refuse to comply.
- 2.8. The PSPO to address anti-social behaviour caused by alcohol consumption was in place for many years and expired on 28 November 2022 and now needs to be reinstated. The PSPO will allow police or other authorised officers to continue to be able to ask someone causing anti-social behaviour to stop drinking or hand over their alcohol, including any unopened cans and bottles. If that person does not comply, they could then be issued with a £100 fixed penalty notice.

# 3. KEY IMPLICATIONS

Outcome	Unmet	Met	Exceeded	Significantly Exceeded	Date of delivery
A PSPO	The PSPO is not	Conditions	Reports of	Residents	TBC
(alcohol	put in place and	are put in	anti-social	feel safe and	
consumption)	authorised	place and	behaviour	this is	
is put in	officers cannot	anti-social	decrease.	reflected in	
place and	enforce	behaviour		the	
enforced by	behaviours.	linked to		resident's	
authorised	Reports of anti-	consuming		survey.	
persons.	social behaviour	alcohol is			
	continue/increase.	enforced.			
A PSPO that	The PSPO is not	The PSPO	Damage	Residents	ТВС
addresses	put in place and	is put in	to our	feel safe and	
the use of	authorised	place and	parks and	this is	
barbecues is	officers cannot	lighting	open	reflected in	
put in place	enforce	and using	areas	the	
and enforced	behaviours.	barbecues	decrease.	resident's	
by authorised	Reports of	is		survey.	
persons.	damage to the	enforced.			
	environment and				
	parks				
	continue/increase.				

#### Table 2: Key Implications

#### 4. FINANCIAL DETAILS / VALUE FOR MONEY

- 4.1 There are no financial implications arising directly from the recommendations in this report.
- 4.2 The levels of charge for Fixed Penalty Notices (FPNs) were approved by Cabinet on 27 September 2018 and set at £100 (reduced to £75 if paid within 10 days). It is proposed that these are kept as the charges for the two PSPO FPNs will be consistent with the other FPNs in place in the Borough.
- 4.3 Signage will be required, but funding for this will come from existing budgets.

# 5. LEGAL IMPLICATIONS

- 5.1 The Royal Borough is empowered under s.59 of the Anti-Social Behaviour, Crime and Policing Act 2014 to make PSPOs where activities carried on in a public place have had, or are likely to have, a detrimental effect on the quality of life of those in the locality;
  - Are, or are likely to be, persistent or continuing in nature;
  - Are, or are likely to be, unreasonable; and
  - Justify the restrictions imposed.
- 5.2 Furthermore, under s.59, the Royal Borough has to consider the restrictions, and the duration of the order proposed.
- 5.3 Section 66 of the Anti-Social Behaviour, Crime and Policing Act 2014 allows that an interested person, i.e. "an individual who lives in the restricted area or who regularly works in or visits that area", may challenge the validity of a PSPO, by application to the High Court where:
  - A local authority did not have power to make the order; or
  - That a requirement under the legislation was not complied with

No such challenge has been received in relation to this proposed PSPO to date, and there have been no indications that anyone is considering such a challenge.

- 5.4 Additionally, Regulation 2 of the Anti-social Behaviour, Crime and Policing Act 2014 (Publication of Public Spaces Protection Orders) Regulations 2014 requires that the Royal Borough must take certain steps to publicise PSPOs.
- 5.5 The legislation stipulates that PSPOs must be subject to regular review. New orders should ideally be reviewed after a year, and thereafter PSPOs must be reviewed triennially.
- 5.6 Finally, under s.71, it must have had regard to the Rights of Freedom of Expression and of Assembly under the Human rights Act 1998, before making the Order. European Human Rights considerations are covered overleaf.
- 5.7 In accordance with the Council's Constitution; Public Space Protection Orders within a <u>single ward</u> have been delegated to the Licensing and PSPO Sub Committee; however as the PSPOs in this report relate to multiple wards these PSPOs must be approved by Cabinet.

#### 6. RISK MANAGEMENT

l able 3: Im	Table 3: Impact of risk and mitigation					
Threat or risk	Impact with no mitigations in place or if all mitigations fail	Likelihood of risk occurring with no mitigations in place.	Mitigations currently in place	Mitigations proposed	Impact of risk once all mitigations in place and working	Likelihood of risk occurring with all mitigations in place.
There is a risk that there could be a legal challenge to the validity of the PSPO process which could result in reputation damage to the council and potential court costs.	Minor	Low	Review by internal and external legal counsel. Public consultation on PSPOs	<ul> <li>Ad hoc PSPO panel to decide on local PSPOs</li> <li>Panel to decide on strategic PSPOs</li> <li>Initial review of individual PSPOs Triennial reviews of all PSPOs</li> </ul>	Minor	Low

# Table 3: Impact of risk and mitigation

# 7. POTENTIAL IMPACTS

- 7.1 Equalities. An Equality Impact Assessment is available as Appendix A.
- 7.2 Climate change/sustainability. There are no known identifiable factors that would impact climate change or sustainability.
- 7.3 Data Protection/GDPR. Data Protection Impact Assessment is not required. The information journey has been captured in the Privacy notice which can be found on <u>Privacy notice :</u> <u>Neighbourhood services | Royal Borough of Windsor and Maidenhead (rbwm.gov.uk)</u>
- 7.4 The Council will give regard to the rights and freedoms set out in Article 10 (right of freedom of expression) and Article 11 (right of freedom of assembly) of the European Convention of Human Rights in order to conclude that the restrictions on such rights and freedoms imposed by this Order are lawful, necessary and proportionate.

# 8. CONSULTATION

- 8.1 A consultation to propose the introduction of the PSPOs took place between 14 June and 19 July 2023 and the summary results are show in in Appendix E.
- 8.2 The consultation consisted of an explanation and copies of the draft PSPOs with a brief outline of the proposal and a short survey. The survey allows local residents or people with a connection to the Borough to express whether they agree or disagree with the proposals.

- 8.3 The consultation was publicised via a press release, social media channels such as RBWM Twitter and Facebook and notices in public areas such as libraries, notice boards in shops/parks and parish council's notice boards.
- 8.4 RBWM consulted with key stakeholders such as Thames Valley Police, Police and Crime Commissioner (PCC), Councillors, Town and Parish Councils, Landowners, Town Centre Managers, and resident's groups.

# 9. TIMETABLE FOR IMPLEMENTATION

9.1 Implementation date if not called in: Immediately. The full implementation stages are set out in table 4.

Date	Details
18 July 2023	Consultation feedback data and stakeholder feedback and collated, into a report for cabinet.
27 July 2023	Cabinet to decide whether a PSPO is appropriate.
27 July 2023	If Cabinet is satisfied that a PSPO is appropriate, the Council's solicitor shall be authorised to issue the Orders with the revised date and seal.
27 July 2023	New Orders are sealed following Cabinet.
28 July 2023	The Orders will be published on the website and notices will be erected at the sites as considered sufficient.
8 September 2023	Challenges to the PSPO must be made to the High Court within 6 weeks of the order being made.
8 September 2024	After 12 months, partner review meeting convened to review whether to continue/amend/remove the orders.

#### Table 4: Implementation timetable

## **10. APPENDICES**

- 10.1 This report is supported by 5 appendices:
  - Appendix A Equality Impact Assessment
  - Appendix B- Draft order for the PSPO relating to alcohol consumption.
  - Appendix C Draft order for the PSPO relating to barbecues.
  - Appendix D Consultation Questionnaire <a href="https://rbwmtogether.rbwm.gov.uk/public-spaces-protection-orders-pspo-consultation">https://rbwmtogether.rbwm.gov.uk/public-spaces-protection-orders-pspo-consultation</a>
  - Appendix E- Responses from consultation

# 11. BACKGROUND DOCUMENTS

- 11.1 This report is supported by 2 background documents:
  - Public Space Protection Orders are established in sections 59 to 75 of the Anti-Social Behaviour, Crime and Policing Act 2014. This can be viewed at: <a href="http://www.legislation.gov.uk/ukpga/2014/12/part/4/chapter/2/crossheading/public-spaces-protection-orders/enacted">http://www.legislation.gov.uk/ukpga/2014/12/part/4/chapter/2/crossheading/public-spaces-protection-orders/enacted</a>
  - Guidance on the legislation is available on the Home office publication: <u>https://assets.publishing.service.gov.uk/government/uploads/system/uploads/attach</u> <u>ment\_data/file/956143/ASB\_Statutory\_Guidance.pdf</u>

Name of consultee	Post held	Date sent	Date returned
Mandatory:	Statutory Officer (or deputy)		
Andrew Vallance	Head of Finance/ interim S151 Officer	18/07/23	18/07/23
Elaine Browne	Head of Law & Governance/ Interim Monitoring Officer	18/07/23	18/07/23
Deputies:			
Mandatory:	Procurement Manager (or deputy) - if report requests approval to go to tender or award a contract		
Lyn Hitchinson	Procurement Manager	n/a	n/a
Mandatory:	Data Protection Officer (or deputy) - if decision will result in processing of personal data; to advise on DPIA		
Samantha Wootton	Data Protection Officer	18/07/23	18/07/23
Mandatory:	Equalities Officer – to advise on EQiA, or agree an EQiA is not required		
Ellen McManus- Fry	Equalities & Engagement Officer	18/07/23	18/07/23
Other consultees:			
Directors (where relevant)			
Andrew Durrant	Executive Director of Place	18/07/23	18/07/23
Heads of Service (where relevant)			
Andrew Aldridge	Community Safety Manager	18/07/23	18/07/23

Confirmation relevant Cabinet	Cabinet Member for Community Partnerships, Public Protection	Yes- approved at briefing paper stage.
Member(s) consulted	and Maidenhead portfolio.	

# **REPORT HISTORY**

Decision type:	Urgency item?	To follow item?
Key decision	No	No
First entered into the Cabinet Forward Plan: 27/06/23		

Report Author: Mandy Mann, Anti-social behaviour coordinator, 07920504572

# Appendix A

# **Equality Impact Assessment**

For support in completing this EQIA, please consult the EQIA Guidance Document or contact <u>equality@rbwm.gov.uk</u>



# 1. Background Information

Title of policy/strategy/plan:	Public Space Protection Orders 2023
Service area:	Neighbourhood Services
Directorate:	Place

#### Provide a brief explanation of the proposal:

- What are its intended outcomes?
- Who will deliver it?
- Is it a new proposal or a change to an existing one?

The overall aim of the Public Spaces Protection Orders is to reduce incidents and improve community cohesion through taking action to tackle anti-social drinking and prohibit people from using barbeques in our parks and open spaces.

The key objectives of the proposed new PSPOs are to prohibit certain behaviours that are causing harassment, alarm and distress in spaces where the public have access and to give powers to Authorised persons to help tackle anti-social behaviour caused by anti-social drinking and barbeques.

Authorised persons such as Community Wardens and Police Officers and PCSOs can use the powers under the PSPO.

The alcohol PSPO has been in place previously but needs to be extended.

# 2. Relevance Check

#### Is this proposal likely to directly impact people, communities or RBWM employees?

- If Yes, state 'Yes' and proceed to Section 3.
- If No, please explain why not, including how you've considered equality issues.
- Will this proposal need a EQIA at a later stage? (for example, for a forthcoming action plan)

Yes, addressing these behaviours. The use of PSPO's is not linked to an individual's race, sex, gender, sexual orientation, disability or age. However, addressing these behaviours would have a positive impact on all people and particularly young people, elderly people and people with disabilities. People who are pregnant may also be positively affected in terms of feeling safer.

The PSPOs are aimed at either people causing ASB whilst drinking in public or people ignoring existing 'No bbq' signage and lighting bbqs and other fires in public places.

If 'No', proceed to 'Sign off'. If unsure, please contact equality@rbwm.gov.uk

#### 3. Evidence Gathering and Stakeholder Engagement

Who will be affected by this proposal?
For example, users of a particular service, residents of a geographical area, staff
Community Wardens will be affected as this will allow them to challenge people.
Residents and tourists who use the parks and open spaces for the purposes of having BBQs.
Among those affected by the proposal, are protected characteristics (age, sex, disability, race,
religion, sexual orientation, gender reassignment, pregnancy/maternity, marriage/civil
partnership) disproportionately represented?
For example, compared to the general population do a higher proportion have disabilities?
No.
What engagement/consultation has been undertaken or planned?
How has/will equality considerations be taken into account?
<ul> <li>Where known, what were the outcomes of this engagement?</li> </ul>
We will do a public consultation for 6 weeks asking residents for their views on the proposal and
giving them an opportunity to share any concerns or ask any questions. We will provide this
consultation electronically but also hard copies for people who do not have access to the internet.
Our wardens will hand hard copies out during their engagement work and can assist people in
completing the form should they have issues.
What sources of data and evidence have been used in this assessment?
Please consult the <u>EQIA Evidence Matrix</u> for relevant data. Examples of other possible sources of
information are in the Guidance document (Section 2.3).
Crime and Community safety data
97% of residents surveyed in the residents survey felt safe in the local area during the day. 82%
of local residents feel safe in the local area after dark.
Perceptions of female safety after dark are comparably lower amongst all age and home
ownership groups.
Groop and open spaces are a key priority to residents and dominant feature that make their level
Green and open spaces are a key priority to residents and dominant factors that make their local
<ul> <li>area a good place to live</li> <li>45% referenced the quality of parks and open spaces</li> </ul>

• 34% referenced access to nature / the countryside

Quality of parks & open spaces (38%), peace and quiet (31%) and community support / getting on / helping each other (26%) are the primary contributors for residents aged 75 & over.

Perceptions of safety are high across demographics but comparably lower amongst residents living in Windsor, female residents, residents aged 75 & over, residents whose activities are limited due to a health condition and residents who own their property outright or rent from the council, housing association or trust.

Just over a quarter (27%) indicated they are concerned about antisocial behaviour in their local area; 40% are not concerned.

• A higher proportion of residents aged 35-74 indicated they were concerned compared to other age groups.

Residents who indicated they were concerned about anti-social behaviour in their local area were asked to detail their main concerns. Reasons were given in residents' own words and these have been categorised into themes for analysis purposes.

• A variety of concerns were raised but the most common are groups of young people / teenagers / children and drug dealing / taking.

# 4. Equality Analysis

Please detail, using supporting evidence:

- How the protected characteristics below might influence the needs and experiences of individuals, in relation to this proposal.
- How these characteristics might affect the impact of this proposal.

Tick positive/negative impact as appropriate. If there is no impact, or a neutral impact, state 'Not Applicable'. More information on each protected characteristic is provided in the EQIA Guidance document (available on the intranet).

	Details and supporting evidence	Potential positive impact	Potential negative impact
Age	Older people may feel less intimidated if there are less groups gathering and drinking and causing ASB.	√	NA
Disability	People with disabilities may feel less intimidated if there are less groups gathering and drinking and causing ASB.	~	NA
Sex	Women may feel less intimidated if there are less groups gathering and drinking and causing ASB.	√	NA
Race, ethnicity and religion		NA	NA
Sexual orientation and gender reassignment		NA	NA
Pregnancy and maternity	Pregnant women may feel less intimidated if there are less groups gathering and drinking and causing ASB.	√	

Marriage and civil partnership	NA	NA
Armed forces community	NA	NA
Socio-economic considerations e.g. low income, poverty	NA	NA
Children in care/Care leavers	NA	NA

# 5. Impact Assessment and Monitoring

If you have not identified any disproportionate impacts and the questions below are not applicable, leave them blank and proceed to Sign Off.

 What measures have been taken to ensure that groups with protected characteristics are able to benefit from this change, or are not disadvantaged by it?

 For example, adjustments needed to accommodate the needs of a particular group

 The public consultation will be available in digital and hard copy format to ensure it is accessible and inclusive.

 Where a potential negative impact cannot be avoided, what measures have been put in place to mitigate or minimise this?

 • For planned future actions, provide the name of the responsible individual and the target date for implementation.

 How will the equality impacts identified here be monitored and reviewed in the future?

 Community safety data will be reviewed through future residents surveys and community safety surveys.

# <u>6. Sign Off</u>

Completed by:	Date: 25/01/2023
Mandy Mann	
Approved by:	Date:

If this version of the EQIA has been reviewed and/or updated:

Reviewed by:	Date:
--------------	-------

### ROYAL BOROUGH OF WINDSOR AND MAIDENHEAD

### ANTI-SOCIAL BEHAVIOUR CRIME & POLICING ACT 2014

#### PUBLIC SPACES PROTECTION ORDER (ALCOHOL CONSUMPTION) ORDER 2023

This Order is made by Council of the Royal Borough of Windsor and Maidenhead ("the Council") in exercise of its powers under Section 59 (1) of the Anti-social Behaviour Crime and Policing Act 2014 ("the Act") and all other enabling powers.

- 1. This Order may be cited as the Royal Borough of Windsor and Maidenhead Public Spaces Protection (Alcohol Consumption) Order 2019 and shall come into operation on [DATE].
- 2. The provisions of this Order shall continue in force for a period of 3 years.
- 3. The land described in the Schedule below shall be "the Restricted Area", being a public place in the area of the Council which is a public space in which the consumption of alcohol is likely to be carried on and is likely to have a detrimental effect on the quality of life of those in the locality
- 4. No person shall refuse to stop drinking Alcohol or hand over any containers (sealed or unsealed) which are believed to contain Alcohol, when required to do so by an Authorised Person.
- 5. Further, under s63 of the Act, any person who fails, without reasonable excuse, to comply with the requirement of a constable or Authorised Person to not consume alcohol, or consumes anything the constable or authorised officer reasonably believes to be alcohol, or fails to surrender any container sealed or unsealed in their possession which is reasonably believed by the constable or Authorised Person to contain alcohol shall commit an offence and shall be liable on summary conviction to a fine not exceeding Level 2 on the Standard Scale or to a fixed penalty notice.
- 6. Depending on the circumstances of a person's failure to comply with this Order, a constable or authorised person may decide that a fixed penalty notice should be issued to the person. Under section 68 of the Act, if a fixed penalty notice is issued and the person pays the fixed penalty to the Council before the end of the period of 14 days following the date of the notice, the person will have discharged any liability to conviction for the offence. However, if payment of the fixed penalty is not made within the required period, proceedings may be brought against the person in respect of any offence of not complying with any part of this Order.
- 7. In this Order "Alcohol" has the meaning given in Section 191 of the Licensing Act 2003 and "Authorised Person" means a police officer, a police community support officer or person authorised in writing by the Council to enforce the provisions of the Act.

8. Any interested person being an individual who lives in the Restricted Area or who regularly works in or visits the Restricted Area wishing to question the validity of this Order on the grounds that the Council had no power to make it or that any of the requirements of the Act have not been complied with may make an application to the High Court within 6 weeks from the date on which this Order is made.

#### SCHEDULE

#### Ascot, Sunningdale and Sunninghill

Church Road Footpath from Station to High Street (Ascot) Green area bounded by Lyndhurst Road, Church Road and Oliver Road. High Street (Ascot) Lower Village Road Lyndhurst Road (from Ascot Station to the junction with Brockenhurst Road), All Souls Road, Victoria Road (from All Souls Road to the junction with Brockenhurst Road) and the adjacent recreation ground. Oliver Road **Oriental Road Quince Close** Station Forecourt (Ascot) Station Hill (Ascot) Sunninghill High Street (from the junction with Charters Lane to the junction with Kings Road) Upper Village Road Victory Fields and Playground (London Road)

## Bisham and Cookham and Hurley and Walthams

Alfred Major Recreation Ground Bath Road Bridge Avenue Children's Play area, Phipps Close, Woodlands Park (White Waltham) High Road Lower Road (the section from Station Hill to the junction with Grange Road) Peace Lane Shergold Way Station Hill Station Parade (Cookham)

# Boyn Hill, Cox Green and Woodlands Park

Altwood Close Altwood Road Barley Mead (including the public footpath which links Barley Mead to Thatchers Drive) and Barley Mead play area/open space. Bath Road Boyn Valley Road Cox Green Lane Cox Green Road Farmers Way Haddon Road Heynes Green and Heynes Green Play Area Northumbria Road Pheasants Croft Play area in Phipps Close Shoppenhangers Road Small green enclosed by Altwood Road and Haddon Road Wessex Way Shopping Parade, Wessex Way play area/open space (including the Service Road area, St Columba's Close, St Chad's Road (the section between St Columba's Close and Wessex Way) and the short section of Wessex Way from the Service Road to Northumbria Road). Westborough Road Wootton Way

#### **Clewer East and Park**

Dedworth Road Green Lane Imperial Road St Leonard's Road

#### **Clewer and Oakley Green**

Clewer Memorial Recreation Ground Dedworth Road Hanover Way Maidenhead Road Windsor Road The area bounded by and including Smiths Lane, Maidenhead Road, Gallys Road, Dedworth Road and Manor Road.

#### Datchet, Horton and Wraysbury

Datchet Recreation Ground (Datchet)

#### **Eton and Eton Wick**

Bell Lane (Eton Wick) Brocas Street to Meadow Lane Eton Court Eton Recreation Ground Eton Wick Recreation Ground and Playground Eton Wick Road (the short section from the junction with Princes Close to the junction with Haywards Mead) Haywards Mead High Street (Eton) Meadow Lane Meadow Lane Car Park South Meadow Lane Tangier Lane until the junction with Sunbury Road The Brocas Public Footpath 51 Eton Public Footpath 30 Eton

#### **Inner Windsor**

Acre Passage/Peascod Place Alexandra Gardens Arthur Road to Maidenhead Road **Bachelors Acre** Barry Avenue **Boots Passage Bridgwater Terrace Charles Street Church Street Gardens** Claremont Road Clarence Road (Peascod Street to Charles Street) Datchet Road Farm Yard George V Memorial Goswell Hill Grove Road James Street King Edward Court Service Road Kings Road until the roundabout Lower Thames Street (including the Windsor and Eton Bridge) Madeira Walk Maidenhead Road Mellor Walk Oxford Road East River Street, and the streets forming the Guildhall triangle **Russell Street** Sheet Street to Kings Road St Leonards Road St Marks Road on from Grove Road Stovell Road and the Footway under A332 Bridge Thames Side **Trinity Place** Vansittart Road William Street Windsor Leisure Centre Car Park and Pleasure Ground Windsor Skate Park (Vansittart Road) The area bounded by and including Alma Road (from the junction with Clarence Road to Windsor and Eton Central Station), Clarence Road (from the junction with Alma Road to Victoria Street), Victoria Street, Sheet Street (from the junction with Victoria Street to the High Street), Park Street (from the junction with Sheet Street to the junction with St Alban's Street), St Alban's Street, Castle Hill, High Street, Thames Street, Thames Avenue, River Street, Barry Avenue (from River Street to the junction with Goswell Road), Goswell Road,

Alma Road Car Park area.

Arthur Road (from the junction with Goswell Road to the junction with Alma Road) and the

#### **Maidenhead Riverside and Belmont**

The area bounded by and including All Saints Avenue (from the junction with Courthouse Road to the junction with St Mark's Road), St Mark's Road (from the junction with All Saints Avenue to the junction with Castle Hill), Wellington Road, Gordon Road, College Rise, College Road (from the junction with Castle Hill to the junction with Belmont Road), College Avenue, Belmont Road, Belmont Drive, Derwent Drive, Loddon Drive and Belmont Crescent. Bath Road

Cookham Road Harrow Lane Raymond Road Riverside Gardens St Mark's Road Walker Court

#### **Maidenhead Town Centre**

The area bounded by and including: Saint Cloud Way (A4), Bad Godesberg Way (A4), Frascati Way, Grenfell Place, Grenfell Road, Queen Street, York Road and Forlease Road. Grenfell Park High Town Road Holmanleaze Kidwells Park Leisure Centre and Megabowl Car Park areas Library fountain area Railway Station Forecourt and Station Approach South Road York Stream Memorial Garden

#### **Oldfield and Bray**

Desborough Park Fane Way

Guards Club Park (including Guards Club Island) and Reitlinger Open Space Shoppenhangers Road

Windsor Road The area bounded by and including Stroud Farm Road, Stompits Road and the cul-de-sacs off (Hendons Way, Lynden Close, The Brambles, Farm Close and Bucklebury Close).

#### Old Windsor

Queens Close Robin Willis Way and Old Windsor Recreation Ground St Luke's Road St Peter's Road Straight Road

#### **Pinkneys Green and Furze Platt**

The area bounded by and including Halifax Road, Halifax Way, Halifax Close, Lincoln Road, Blenheim Road and Lancaster Road.

The green area between Blenheim Road and Alwyn Road To include all of Shifford Crescent Ashcroft Road Bath Road Boyn Grove Park Cookham Road Deansfield Close Hampden Road **Highway Avenue Highway Road** Mulberry Walk Oaken Grove Recreation Ground **Oldershaw Mews** Sunderland Road Shifford Crescent (from the junction with Switchback Road North to the junction with Whitchurch Close), the Service Road which runs between Shifford Crescent and Switchback Road North and the adjacent green area.

#### THE COMMON SEAL of the ROYAL BOROUGH OF WINDSOR AND MAIDENHEAD

was hereunto affixed this

in the presence of:

# Appendix C

#### ROYAL BOROUGH OF WINDSOR AND MAIDENHEAD

#### ANTI-SOCIAL BEHAVIOUR, CRIME AND POLICING ACT 2014

#### PUBLIC SPACES PROTECTION ORDER (BARBECUES) ORDER 2023

- 1. This Order is made by the Royal Borough of Windsor and Maidenhead ('the Council') pursuant to section 59 of the Anti-social Behaviour, Crime and Policing Act 2014 ('the Act') and all other enabling powers.
- 2. This Order may be cited as the Royal Borough of Windsor and Maidenhead Public Spaces Protection (Barbecues) Order 2023 and shall come into effect on [DATE].
- 3. The Council is satisfied on reasonable grounds that:
  - (i) the activities below have been carried out in public places within the Council's area and have had a detrimental effect on the quality of life of those in the locality; and
  - (ii) the effect, or likely effect, of the activities:
    - a. is, or is likely to be, of a persistent or continuing nature;
    - b. is, or is likely to be, such as to make the activities unreasonable; and
    - c. justifies the restrictions imposed by this Order.
- 4. The activities with which this Order is concerned are:

Persons using barbecues in public places.

- 5. The Council is satisfied that the prohibitions which are imposed by this Order are ones which are reasonable to impose in order to prevent the detrimental effect of the activities from continuing, occurring or recurring, or to reduce that detrimental effect or to reduce the risk of its continuance, occurrence or recurrence.
- 6. The Council has had particular regard to the rights of freedom of expression and freedom of assembly set out in Articles 10 and 11 of the European Convention on Human Rights and has concluded that the prohibitions of this Order are compatible with those rights and do not unlawfully infringe those rights.
- 7. This Order shall be in force for a period of 3 years from the date when this Order is made (shown below in this Order). This Order applies to all persons at all times while it remains in force.
- 8. This Order applies to 'the Restricted Area' which is the land set out in Schedule A to this Order, being all public places within the boundaries of the Royal Borough of Windsor and Maidenhead.
- 9. The prohibition imposed by this Order is the following:

 No person may light, cook with, set up or otherwise use a barbecue or barbecues in the Restricted Area (defined in this Order as all public places within the boundaries of the Royal Borough of Windsor and Maidenhead).

For the purposes of this Order, a barbecue includes any permanent, disposable, temporary, makeshift or homemade barbecue or any open fire for the purposes of heating or cooking food.

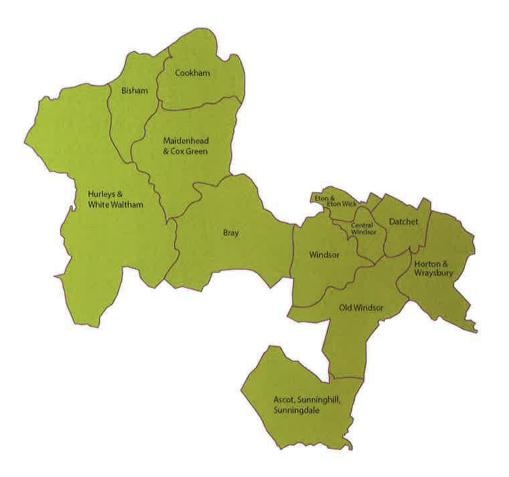
10. Under section 67 of the Act, any person who, without reasonable excuse lights, cooks with, sets up or otherwise uses a barbecue or barbecues in the Restricted Area shall be guilty of an offence and shall be liable on summary conviction to a fine not exceeding level 3 on the standard scale or shall be liable to be issued with a fixed penalty notice.

A person does not commit an offence under section 67 of the Act by failing to comply with a prohibition that the Council did not have power to include in this Order.

- 11. Depending on the circumstances of a person's failure to comply with this Order, a constable or authorised person may decide that a fixed penalty notice should be issued to the person. Under section 68 of the Act, if a fixed penalty notice is issued and the person pays the fixed penalty to the Council before the end of the period of 14 days following the date of the notice, the person will have discharged any liability to conviction for the offence. However, if payment of the fixed penalty is not made within the required period, proceedings may be brought against the person in respect of any offence of not complying with any part of this Order.
- 12. Under section 66 of the Act, any interested person (meaning any individual who lives in the Restricted Area or who regularly works in or visits the Restricted Area) may apply to the High Court within 6 weeks of the date when this Order is made to question the validity of this Order on the grounds that:
  - (i) The Council did not have power to make the Order or to include particular prohibitions imposed by this Order; and/or
  - (ii) Any requirement under Chapter 2 of the Act was not complied with in relation to this Order.

The Restricted Area is all public places within the boundaries of the Royal Borough of Windsor and Maidenhead

The boundaries of the Royal Borough of Windsor and Maidenhead are shown on the boundary map below



#### THE COMMON SEAL of the

#### ROYAL BOROUGH OF WINDSOR AND MAIDENHEAD

was hereunto affixed

this day of 2023

in the presence of:

# Appendix D



# Proposal to introduce Public Spaces Protection Orders (PSPO) in Windsor, Maidenhead and Ascot

# COMMENT FORM

Please see supporting information explaining the proposed order before completing this form.

### 1. In what capacity do you wish to respond to this consultation?

- □ As a local resident
- □ On behalf of a local business
- □ On behalf of a community or voluntary group
- □ Other (please specify)

#### 2. What is your postcode?

#### 3. Which age band best describes you?

- □ Under 18
- □ 18-24
- □ 25-34
- □ 35-44
- □ 45-54
- □ 55-64
- $\square$  65 and over

4. How far do you agree or disagree with the proposed Public Spaces Protection Order (PSPO) for Windsor, Maidenhead and Ascot? (Please tick)

Type of PSPO	Strongly agree	Agree	Disagree	Strongly disagree
A PSPO to address: Prohibition of BBQs in public spaces – Borough wide				
A PSPO to address: Alcohol consumption- Borough wide				

- 5. Have you experienced any other issues in relation to anti-social behaviour in public spaces?
- 6. Do you have any comments or suggestions on the proposed Public Spaces Protection Orders (PSPO) for Windsor, Maidenhead and Ascot?

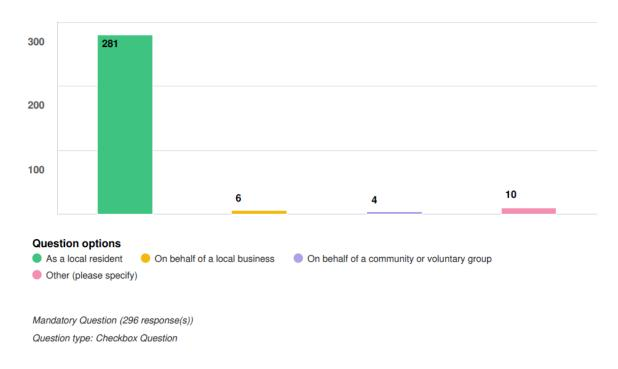
Thank you for your responses.

This consultation closes at midnight on Wednesday 19 July 2023

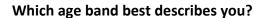
Completed surveys can be returned to FAO Mandy Mann, Community Safety, Town Hall, St Ives Road, Maidenhead, SL6 1RF

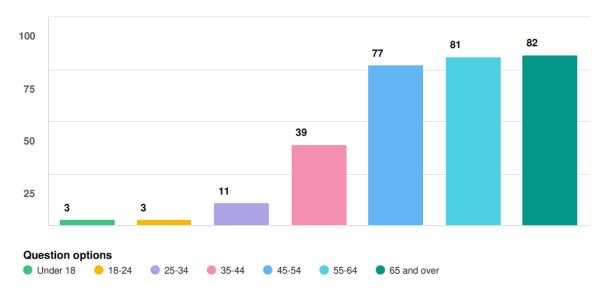
# Appendix E - Responses from consultation

The consultation to propose the introduction of the PSPOs, ran from 14 June 2023 and until 19 July 2023. There was a total of 296 responses to the consultation, the results are show in the graphs below.



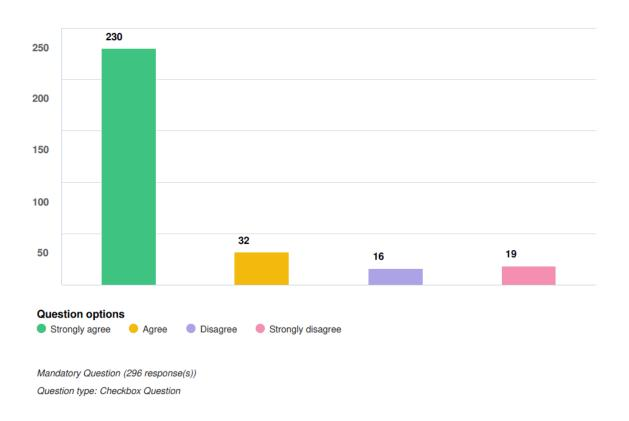
#### In what capacity do you wish to respond to this consultation?





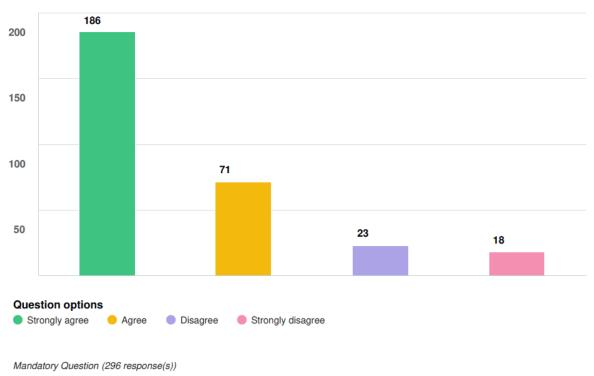
Mandatory Question (296 response(s)) Question type: Checkbox Question How far do you agree or disagree with the proposed Public Spaces Protection Order (PSPO) for Windsor, Maidenhead and Ascot?

A PSPO to address: Prohibition of BBQs in public spaces – Borough wide.



How far do you agree or disagree with the proposed Public Spaces Protection Order (PSPO) for Windsor, Maidenhead and Ascot?

A PSPO to address: Alcohol consumption- Borough wide



Question type: Checkbox Question